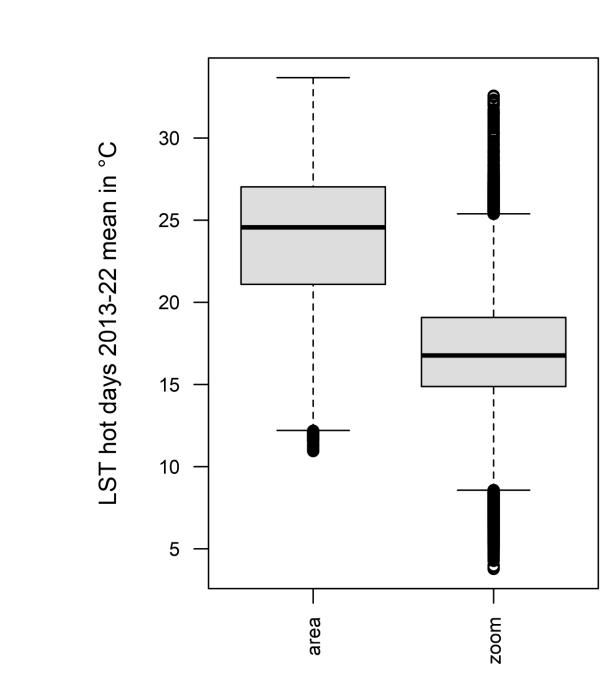
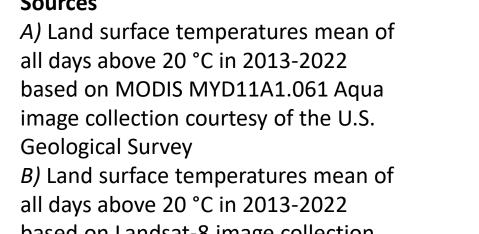


Surface Temperature B – Zoom (Landsat) Land surface temperature mean of all days above 20 °C in 2013-2022



Surface Temperature

A – Area (MODIS)




32,3

Geological Survey

B) Land surface temperatures mean of all days above 20 °C in 2013-2022 based on Landsat-8 image collection courtesy of the U.S. Geological Survey

Figure: Boxplot of the Land surface temperatures of both images; Area (A) with 99640 values and zoom (B) with 2171808 values



Wilderness Camp

Tree loss by year

Year 2022

Virgin forests for which studies have been submitted for inclusion

Virgin and quasi-virgin forest included in National Catalogue

Special Conservation Zone

National Parks

Significant risk level for illegal loggingRoads

Sources

Virgin and quasi-virgin forest included in National Catalogue,
Virgin forests for which studies have been submitted for inclusion, Significant risk
level, National Parks and Special Conservation Zone: lemncontrolat.ro

https://lemncontrolat.ro/risk-assessment-and-mitigation/ Tree loss: Hansen/UMD/Google/USGS/NASA Basic data (cities, roads, water, ...): Open Street Map Base map: Google satellite (QMS)

Created 05/2023 by A. Dichte & C. Gohr

Further information to the layer of risk areas for illegal logging

• The developed map represent a self-assessment of the Competent Authority (MMAP), for the year 2015;

The map was developed based on the information gathered during 2012-2014;
Updating this map must be done at least once a year during a participatory and transparent process. On this occasion, the working methodology will be updated as well;

The map of risk areas does not actually show the mapping of illegal logging;

Within the identified risk areas, there are forest areas managed in a sustainable way;

• It is not forbidden to legally harvest wood in these areas;

significant risk level — will be considered by to the competent authority for the purpose of substantiating control plans over the implementation of EUTR (EU Timber Regulation no. 995/2010). This level of risk will represent a minimal approach for operators. Thus, "operators" are still required to: (i) conduct risk assessments and (ii) identify risk factors on a case-by-case basis in order to be able to establish risk mitigation measures. (https://lemncontrolat.ro/interactive-maps/map-of-risk-areas-for-illegal-logging/)

